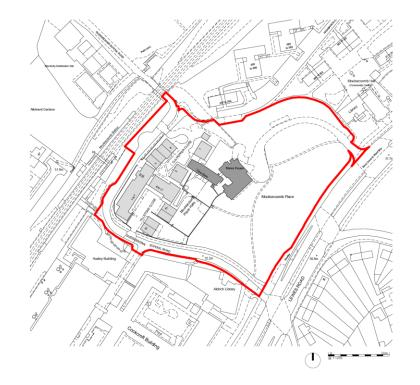
# Moulsecoomb Place, Lewes Road BH2022/03893





 Proposed minor demolitions/alterations, repair, extension (including single storey extension to link the Manor House and Tithe Barn and accessible lift to the northern side of the Tithe Barn) partial demolition of flint walls to garden area, bin and cycle storage, provision of ground source heat pump and associated alterations to hard and soft landscaping.





## Site photographs



Fig. 4.8: The Manor House and the later harn as seen from the grounds (2018 photo).



Fig. 4.11: The Manor House as seen from the east with the student housing behind (2018 photo).



Fig. 4.48: The courtward linking the Manor House, its rear extension and the 19th century harm.



Fig. 4.7: A recent flint and brick staircase with modern treads.



Fig. 4.46: Part of the Victorian extension to the Manor House as seen from the internal courtyard, with the fire escape.



## Site photographs



Eastern end of the Tithe Barn and Manor Yard



Northern elevation of Tithe Barn



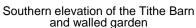


Rear wing of the Manor House housing the social club and later 20th Century addition





1913 wing of the Manor House and adjacent flint wall



#### **Internal site photos**





Interior photos of the 1913 wing of the Manor House



Internal staircase within Manor House



Second floor of Tithe Barn





Existing Social club within the rear of the Manor House



Ground floor interior of the Tithe Barn



Proposed demolition plan







င္သ

#### Proposed Floor plan Level 00



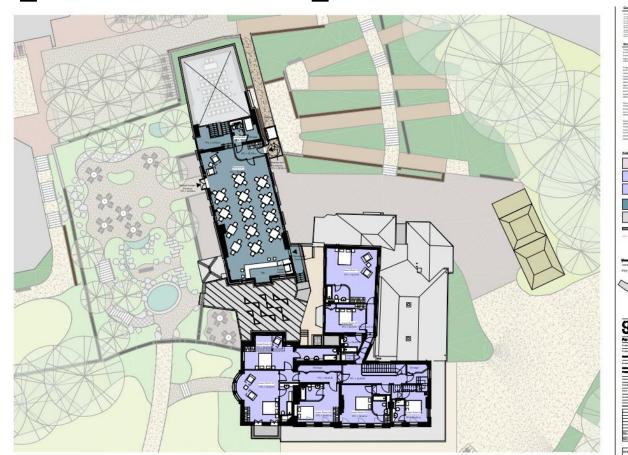


#### **Proposed demolition Plan Level 01**



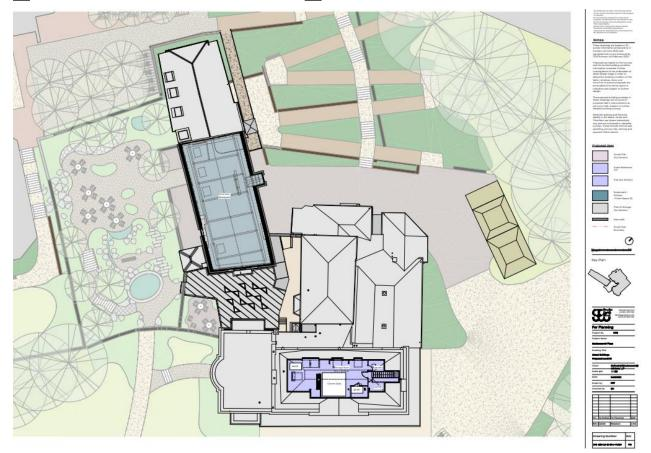


#### Proposed floor plan level 01





### Proposed floor plan level 02





#### **Proposed demolition elevations Manor House**





#### **Proposed demolition elevations Tithe Barn**



Brighton & Hove City Council

## **Key elevation images**

Proposed lift



Proposed Long Elevation 1A

Proposed roof enclosure over the Manor Yard

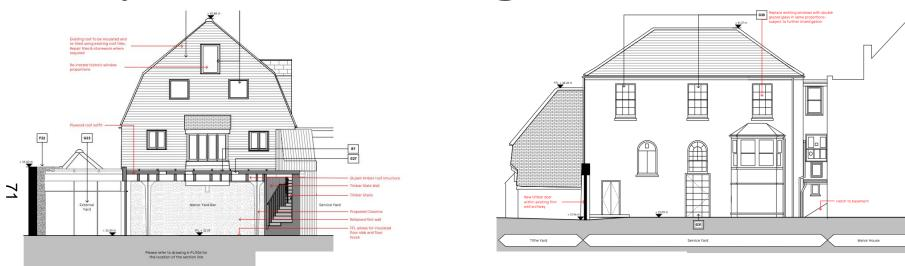




ID

Proposed Long Elevation 3A

#### **Key elevation images**



Proposed Elevation 4

This group of drawings show the alterations to the listed buildings from within the Manor Yard.





Proposed Cross Section B

## **Proposed Visual(s)**







Fig. 6.18: Axonometric view of the proposed infill building between the tithe barn and the Manor House.

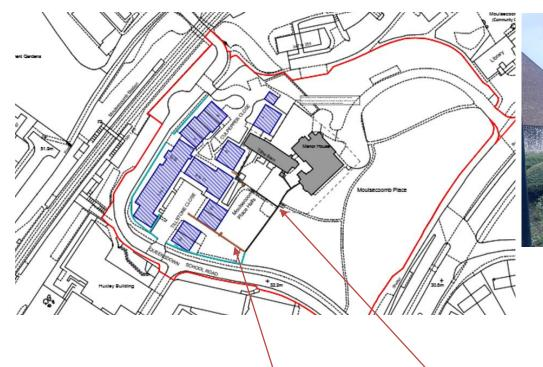




Fig. 6.20: Proposed south-west elevation of the barns and Manor House, showing the opening to the flint wall leading to the infill building.



Fig. 6.19: Proposed section through the Manor House and north-east elevation of the barns.







Flint wall to be removed

Long section of flint walling to be removed.

Long section of flint wall to be retained





#### **Key alterations**

- External
- Replacement windows/doors- some with secondary or double glazing
- Repair stonework/brickwork/roof tiles
- New bridge connection to walled garden
- New roof covering to Manor Yard
- Removal of existing external metal staircase and provision of new timber staircase
- Removal of later extensions
- Addition of new external lift and walkway to the north of Tithe Barn.
- Removal of some areas of flint walling

#### Internal

- Removal of later partitions
- Sub-divisions for fire lobbies and en-suites within guest rooms
- Restore the double height space within the Tithe Barn
- New internal all weather lobbies



 The impact of the proposals upon the character and appearance of these Grade II listed buildings.



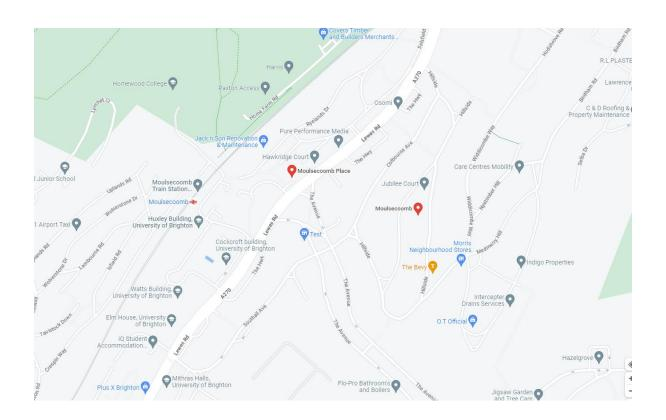
#### **Conclusion and Planning Balance**

- The proposals retain, restore and convert the listed buildings to provide a range of uses that enable the buildings to become more widely accessible.
- The proposals would include the removal of unattractive later additions, better revealing historic features.
- The subdivisions for lobbies and en-suite facilities would not be full height and are easily reversible.
- The internal alterations to the Tithe Barn would allow for a double height space removing the later mezzanine.
- The proposed lift improves pedestrian accessibility and is finished to match the main barn. In addition the lift is discreetly located.
- The proposed roof cover to the Manor yard is considered acceptable subject to conditions to ensure high quality materials are used.
- The removal of some flint walling is regrettable however, the use of flint elsewhere on the application site goes some way towards mitigating the loss.
- The application is therefore not considered to harm the historic character and appearance of these grade II listed buildings in accordance with policies CP15 of the City Plan Part 1 and DM27 of the City Plan Part 2. Therefore the application is recommended for approval.

#### **ENDS**



#### Map of application site





## Aerial photo(s) of site



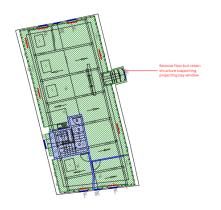


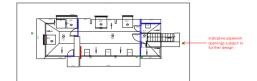
## 3D Aerial photo of site





#### Proposed demolition Plan level 02









### Proposed roof plan





#### Flint wall to be removed (additional)





